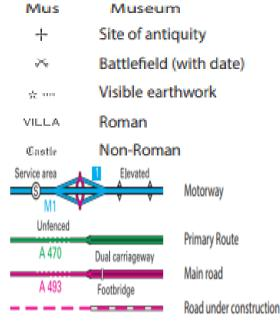
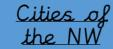


### Regions over time





# Counties of the NW



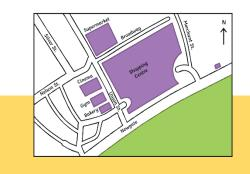




## **Key Vocabulary**

England, North West, Chester, maps, regions, hills, mountains, coasts, rivers, source, land-use, settlement, characteristics, north, south, east, west, 4-figure grid reference, compass points, sketch, observe, measure, record, East/West Midlands, East Anglia, Yorkshire

# **Chester - Year 3**



Park



**Buildings** 



Roads

Key

Not to scale

#### **Fieldwork**

- 1. Go to Chester, <u>observe</u> and <u>record</u> any human and physical features you see.

  What did you find?
  - 2. Take photos of places you see.
  - 3. Sketch maps of your journey.

### **River Dee**



The **River Dee** is a river in the United Kingdom. It flows through parts of both Wales and England, forming part of the border between the two countries.

The river rises in Snowdonia, Wales, flows east via **Chester**, England, and discharges to the sea in an estuary between Wales and the Wirral Peninsula in England. It has a total length of 110 km (68 miles).

#### Human & Physical Feature map



